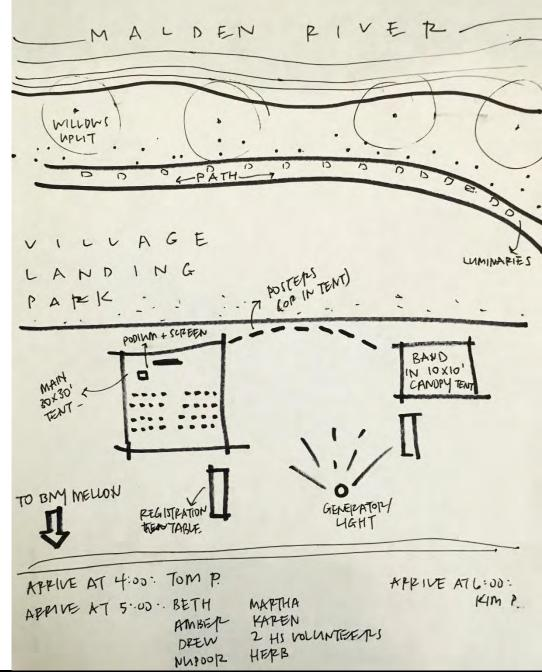
MALDEN RIVER GREENWAY



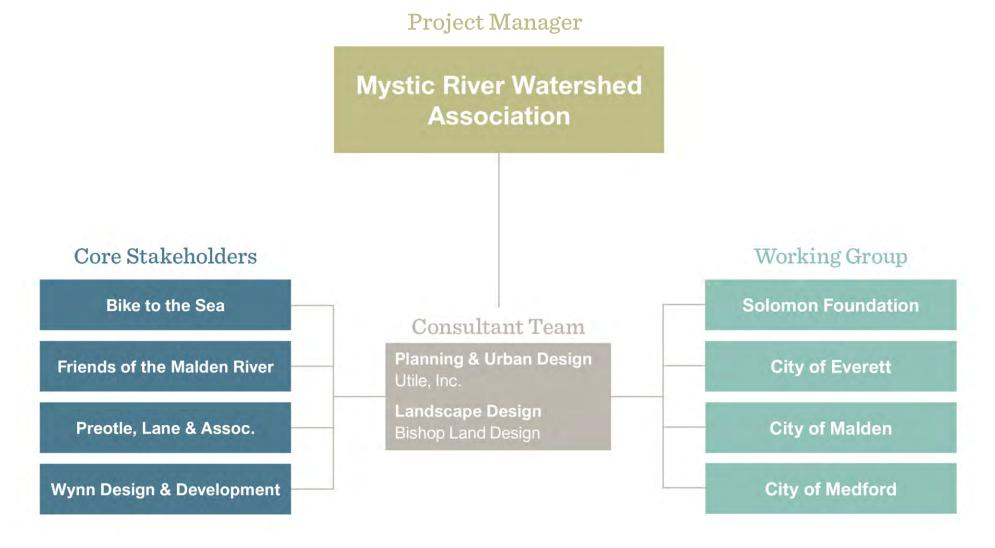
Public Meeting #3 Agenda

- 6:35: Welcome Patrick Herron, Mystic River Watershed Association
- 6:40: Opening Remarks Mayor DeMaria
- 6:50: Agency/Elected Official Remarks
- 6:55: Presentation of Final Greenway Plan
- 7:15: Open House Celebration Mingling,
 Plan Feedback, Band
- 8:00: Closing Remarks



Malden River Greenway

Organizational Chart

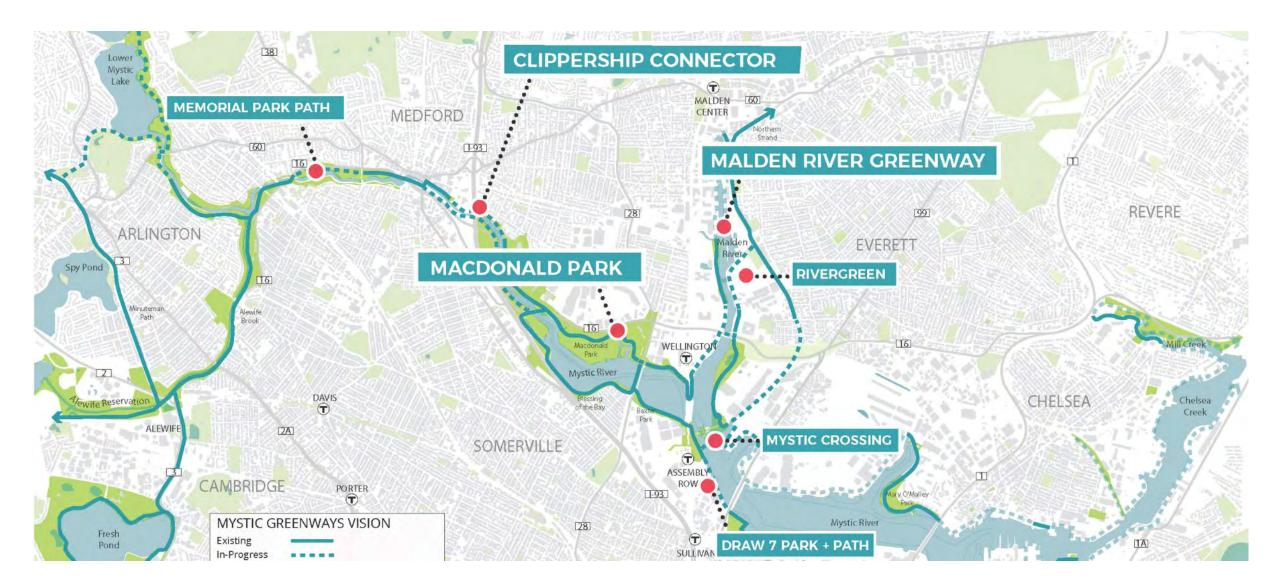






Malden River Greenway

Mystic River Greenways





Malden River Greenway could fill the gap in a Lynn to Arlington Link







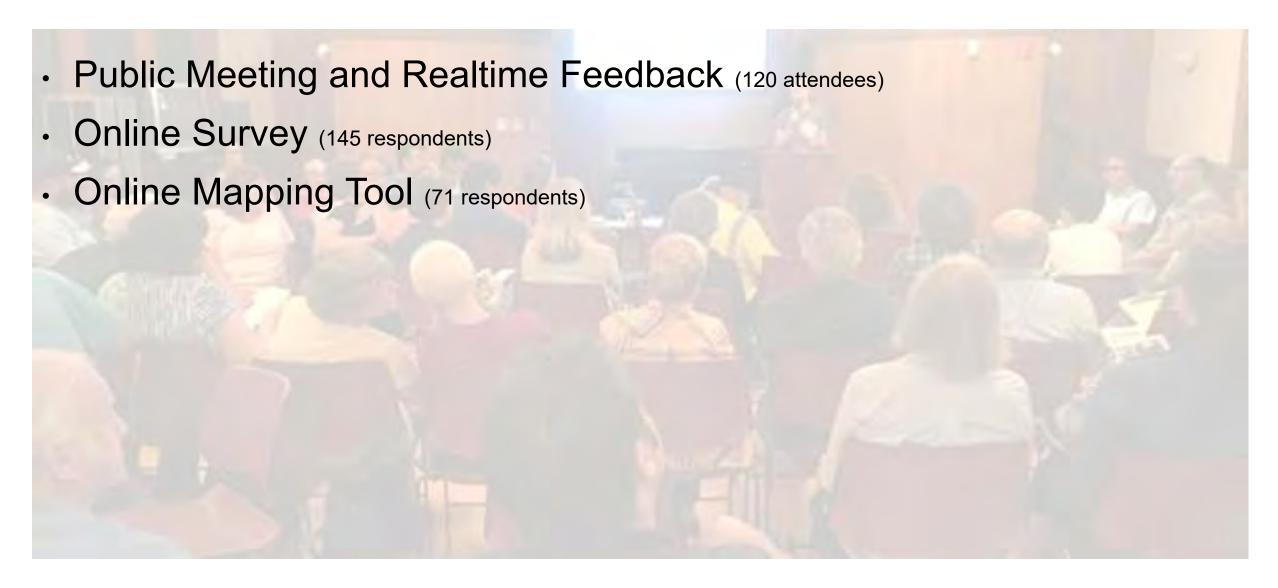
Community Engagement Feedback





Malden River Greenway

Community Engagement: Venues for Public Input



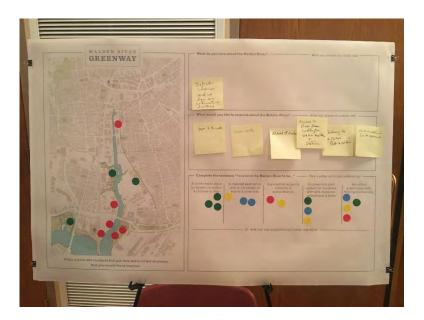


Community Engagement: Public Meeting #1

- Public Meeting and Realtime Feedback
 - Open house style meeting with activity boards
 - Presentation of the project, study area analysis, opportunities and constraints
 - Group breakout conversations and feedback







Public Meeting at the Malden Library





















Community Engagement: Public Meeting #1 Takeaways

KEY THEMES FROM PUBLIC MEETING JUNE 26, 2017

EXISTING RIVER USES

Can't get there! (except at River's Edge, Comcast building, Medford St Bridge)

Run (but broken path system makes it difficult)

Bike (mostly Northern Strand which is disconnected from the river)

Boating (mostly crew, but hard to view from the land)

Nearby destinations (ie- Night Shift in Everett, but not connected to river)

CHARACTER OF THE MALDEN RIVER

Channelized, invisible, urban, industrialized, paved over, connects two T stations

Peaceful and guiet; provides access to nature (birds) and relief from the noise and traffic of the cities

Connects three cities, a unifying element

NEEDS/DESIRES FOR IMPROVEMENT

Clean-up the river, and keep it clean; (deal with trash and water quality/sediments)

Improve connectivity for walking/biking and add a bridge across

More wildlife habitat/natural areas

More and better boating options

Create programming (public art, markets, festivals, group exercise)







Community Engagement: Public Meeting #2

- Representatives from all three surrounding cities attended
- Over 80 people participated in the workshop, sharing their reflections on the initial concepts
- Attendees offered input on future opportunities for recreation, open space and community programming along the river.
- Breakout groups made certain that each person at the meeting had an opportunity to participate









11

utile





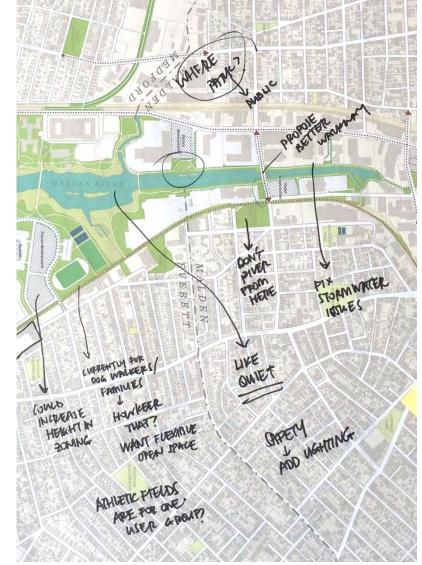
Community Engagement: Public Meeting #2

Malden River Greenway







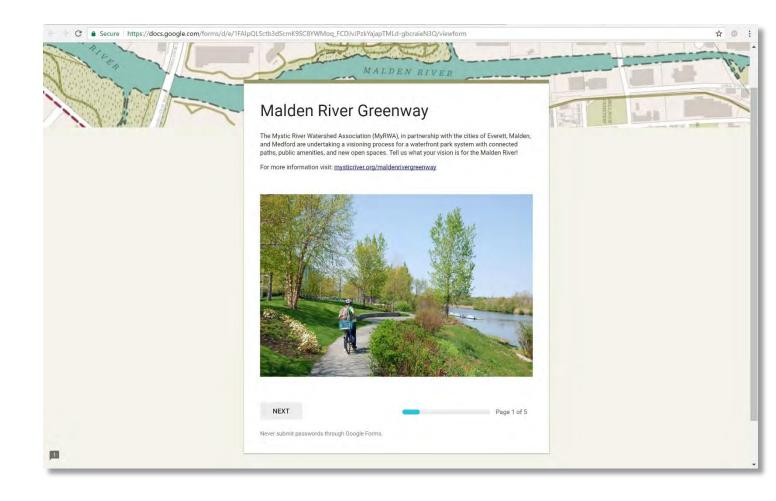




NRWA BL

What we heard!

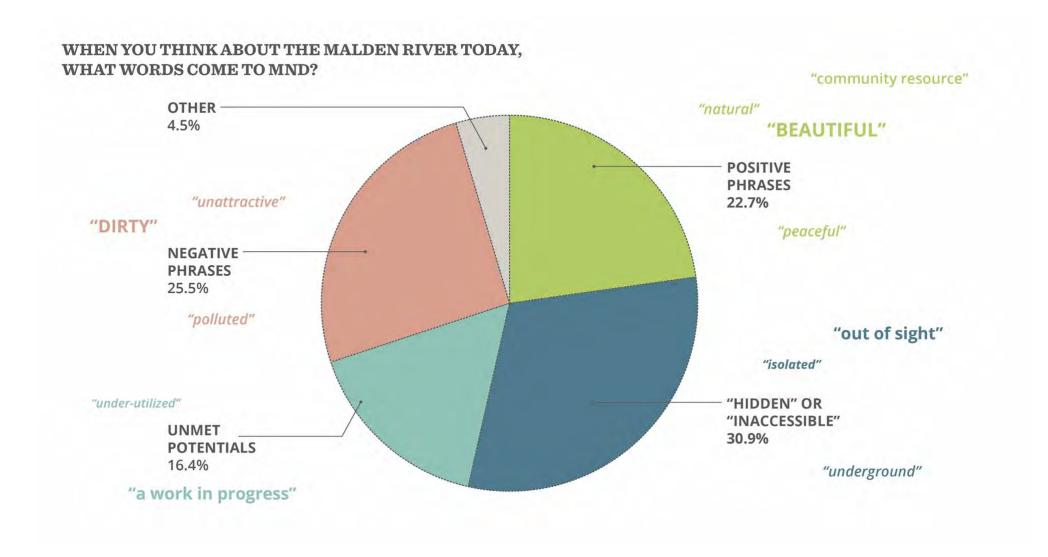
- Phrases for vision statement
- Most important factors for vision:
 - Access
 - Community Uses
 - Connectivity
- Information about respondent
 - · What they do on the riverfront
 - How they access the river
 - How they get to the river (drive, walk, bike, transit)
 - How often they visit the Malden River?
 - User Profile (age/gender/race)
- General Comments





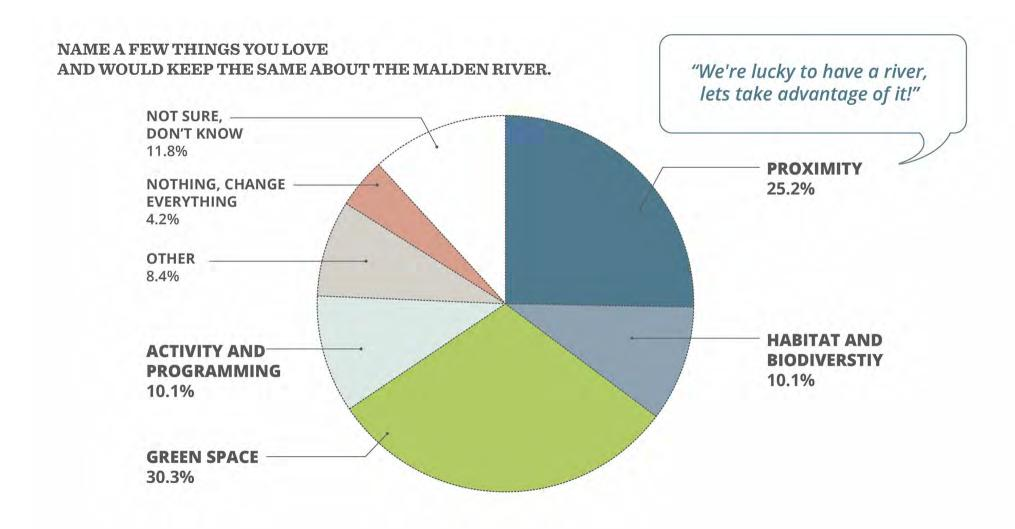


Malden River Greenway





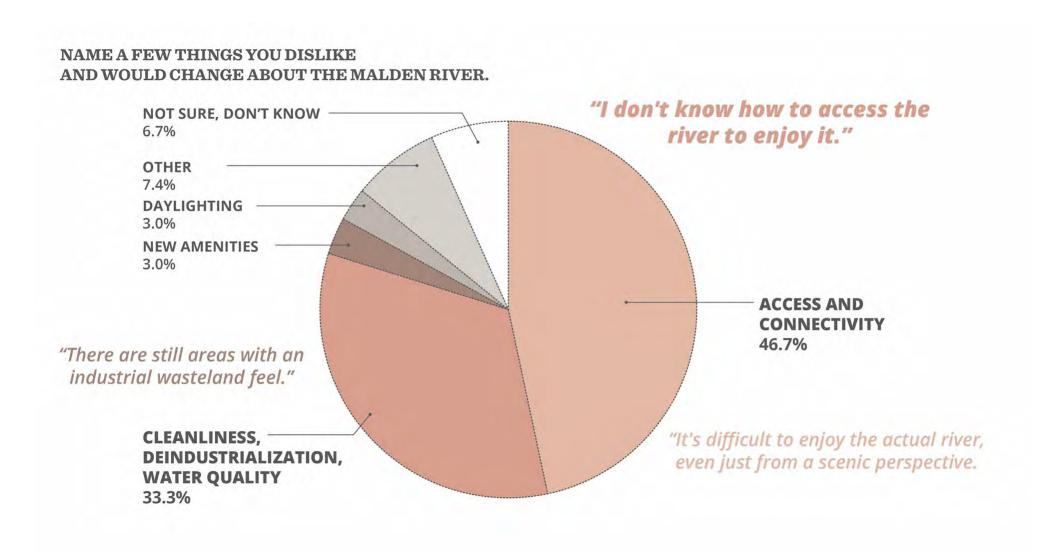






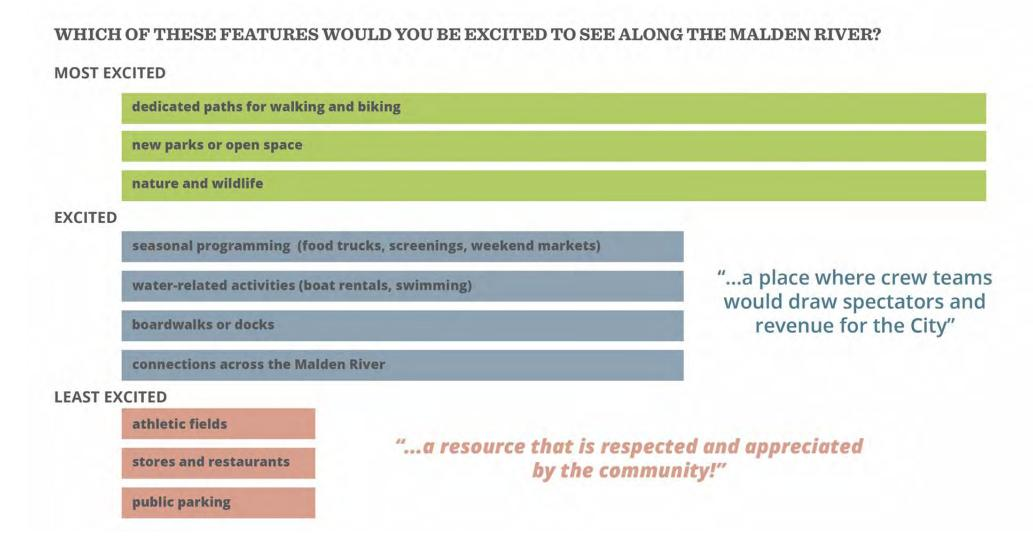


utiledesign.com













Community Engagement: Mapping Survey

Malden River Greenway

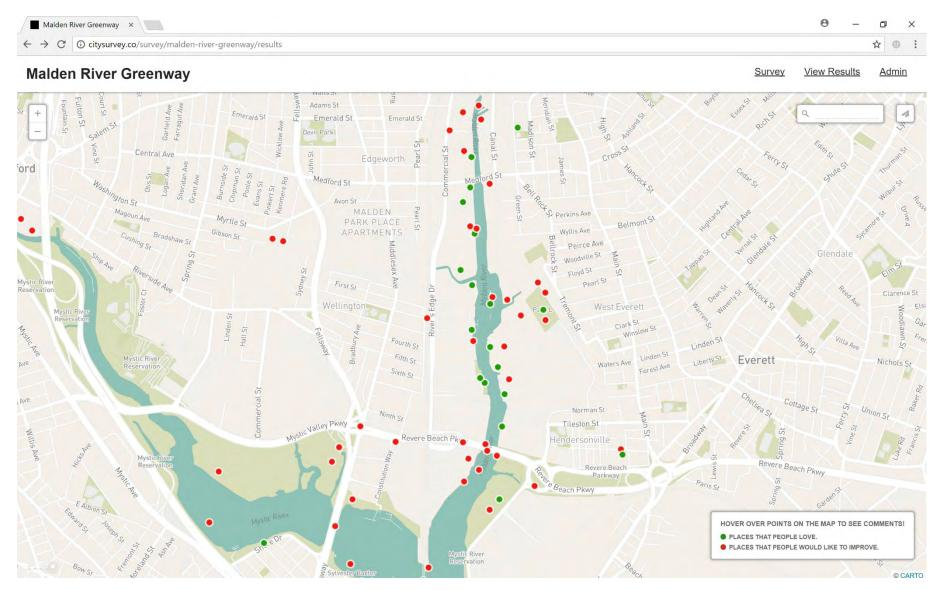
Tool ties responses to a point on the map

Places that people love...

"beautiful, well-maintained landscape - all waterfront parks should be like this one!"

Places that people would like to improve...


"remove tires and possibly submerged trucks"





Framework Plan



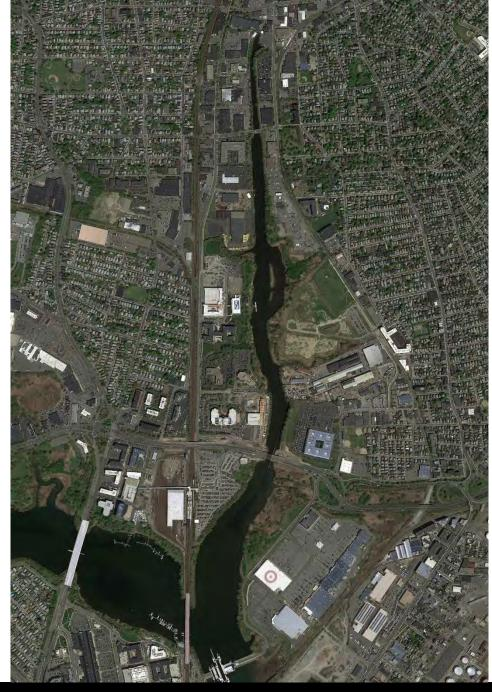




Framework Plan Design

Planning and Design Objectives

- Design a safe, convenient and accessible path system (walking, running, biking) for local residents and visitors
- Build an urban greenspace with thriving biodiversity
- 3. Promote a healthy lifestyle through active design and open space programming
- 4. Create a green open space network that provides a key link in a larger regional greenway system



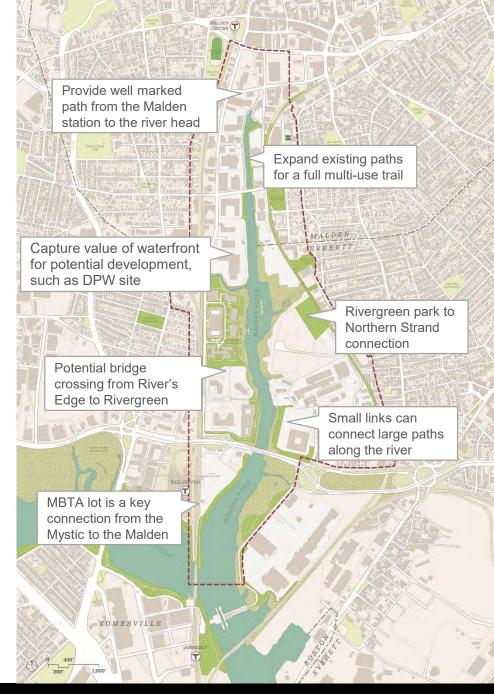




Opportunities

- New connections from the MBTA stations will provide multimodal connections for outside visitors
- Connecting the Northern Strand Trail to the Rivergreen Park will provide a direct connection to the river for local residents
- A land bridge over the Orange Line tracks will provide direct access for the Wellington neighborhood to the riverfront
- Underutilized or undeveloped sites should capture the value of waterfront access in future development.

Malden River Greenway

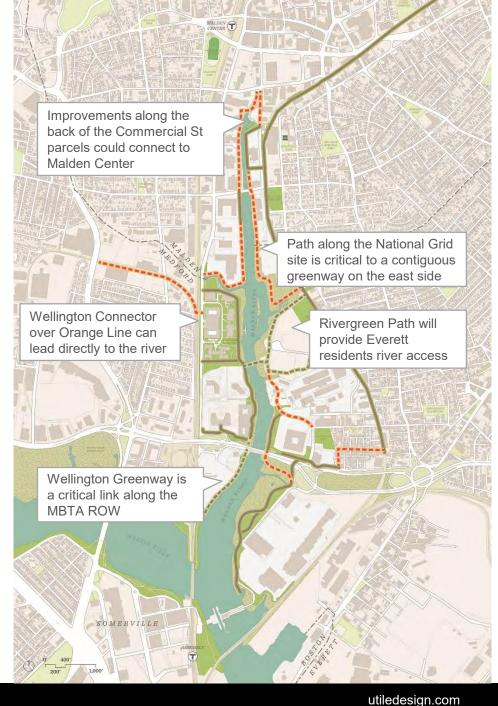




21

Path Network: Existing, Planned, and Gaps

- The National Grid Site and the western edge of the river in Malden are two focus areas for connecting the greenway
- Rivergreen will be constructing a full path to the water as part of the redevelopment plan
- The Wellington Greenway is also in the planning stages and will connect under Revere Beach Parkway
- The potential pedestrian bridge from the Wellington Neighborhood could be a significant link to draw residents to the river.





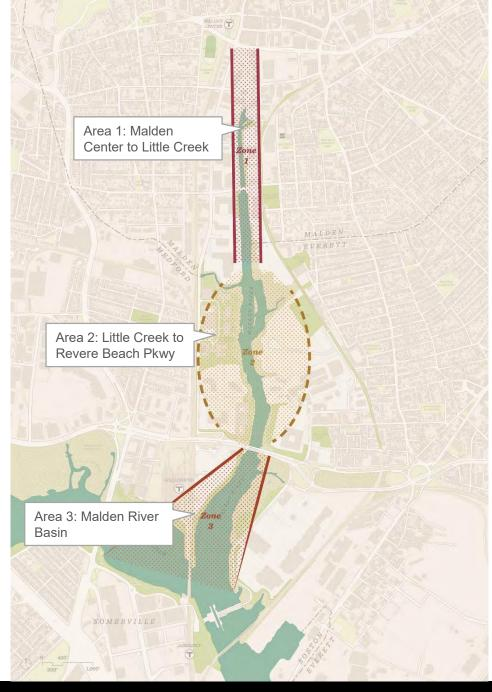
Framework Plan Character Areas

Three Character Zones

The Malden River Greenway can be defined by three character zones that offer different waterfront and open space experiences.

This variety of conditions lends itself to

- Capturing unique natural conditions and the restoration of degraded areas,
- Evolving landscape concepts for each area,
- Programming alternatives and distinct recreational uses
- Creating a physical continuity in the greenway system, but with a consistent

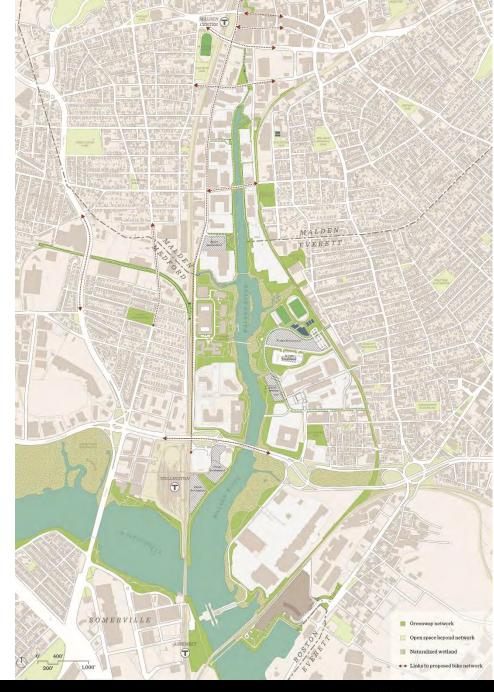




Framework Plan Design

Planning and Design Objectives

- Design a safe, convenient and accessible path system (walking, running, biking) for local residents and visitors
- Build an urban greenspace with thriving biodiversity
- 3. Promote a healthy lifestyle through active design and open space programming
- 4. Create a green open space network that provides a key link in a larger regional greenway system







Malden Center to Little Creek





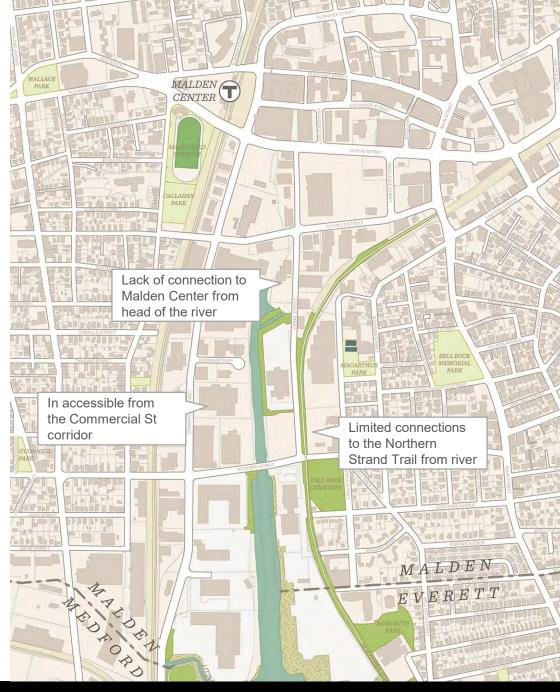


Malden Center to Little Creek


Existing Character

- Largely inaccessible to the public and preexisting paths are disconnected from one another.
- Existing path system is not up to reasonable standards for a multi-use path system.
- The hard edge condition contributes to excess stormwater runoff into the river
- Currently, it lacks connection to Malden Center and the Northern Strand Trail

Malden River Greenway



Malden Center to Little Creek: Area Conditions



Parking lot at the edge of the river bank prohibits access



Trail ends abruptly at parking lot



Looking south from Medford St



Trail is narrow and not well maintained



Publicly Inaccessible riverfront



BLD, BISHOP LAND DESIGN, LLC

Malden Center to Little Creek

Future Character

- Harder tree lined edge with an "urban condition"
- Both a promenade and a pathway system



Lachine Canal, Montreal



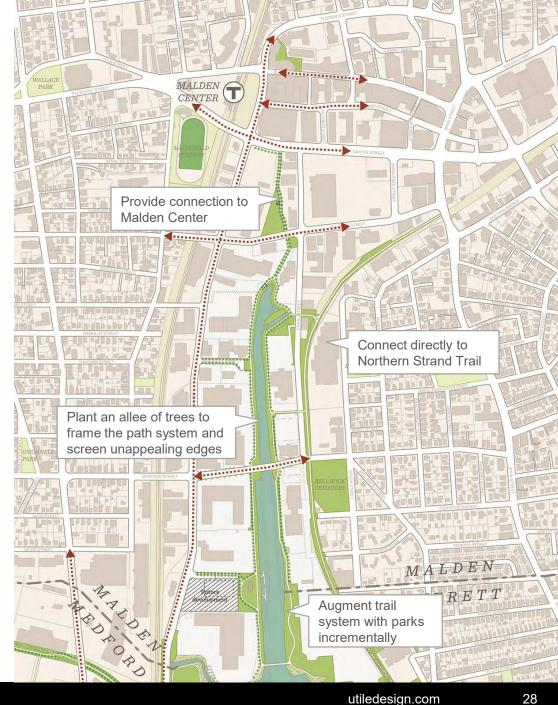
Damme Canal, Belgium




Ship Canal, Seattle



River Seine, Paris











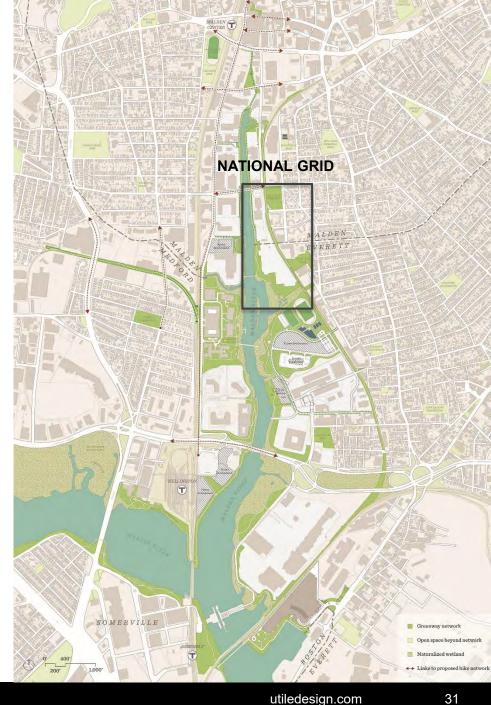
RWA BLD BISHOP LAND DESIGN, LLC

Project Opportunity: National Grid Site

- A combination of hard and natural shoreline conditions
- Direct access from Medford Street bridge and Northern **Strand Trail**
- Key missing link between Rivergreen and Malden River Walk north of Medford St



Aerial photo of National Grid site







National Grid Path: Existing Conditions

- At the northern end of the property the shoreline is adjacent to the National Grid facilities
- At the southern end, there is more distance between the facilities and the river, creating a naturalized condition paired with existing wetlands



Access to the river is blocked by security fencing that could be moved



National Grid property and fencing ends abruptly at the shoreline







Wetland areas provide natural buffer between the shore and National Grid



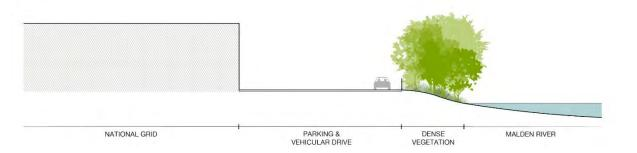
utile

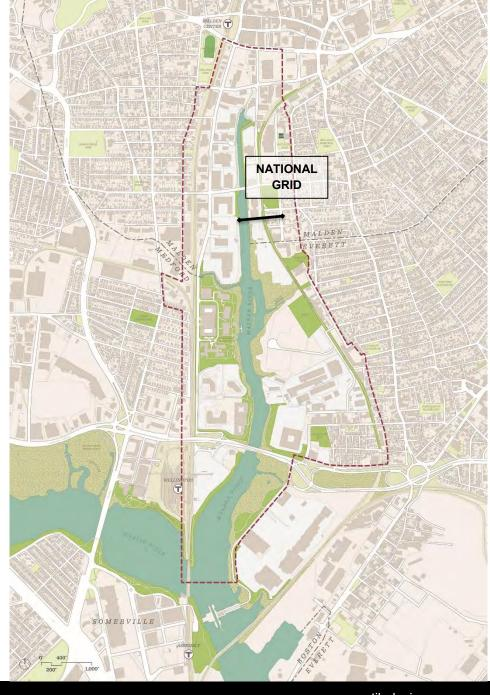


National Grid Edge Conditions



Inaccessible Riverfront with Dense Vegetation - National Grid











Little Creek to Revere Parkway





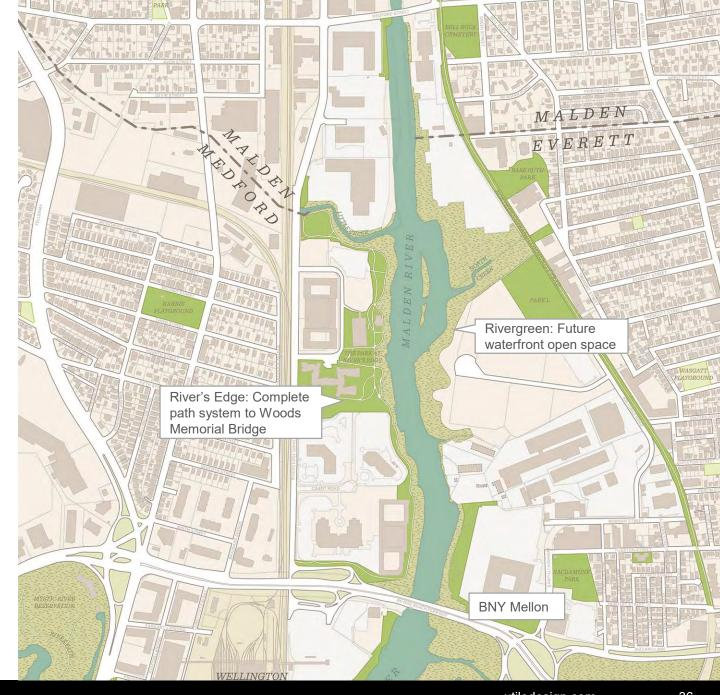


Little Creek to Revere Pkwy

Existing Character

- The west side of the river from the Malden city line to Revere Beach Pkwy is complete or under construction
- The east side of the river in this area is largely underutilized and undeveloped
- The Rivergreen site will be redeveloped with future waterfront open space and new connections







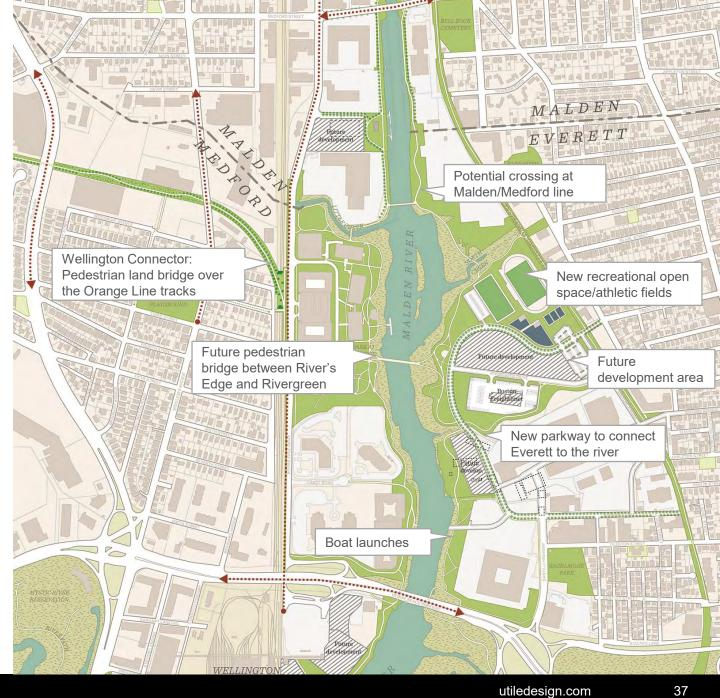
Little Creek to Revere Pkwy



River's Edge, Medford

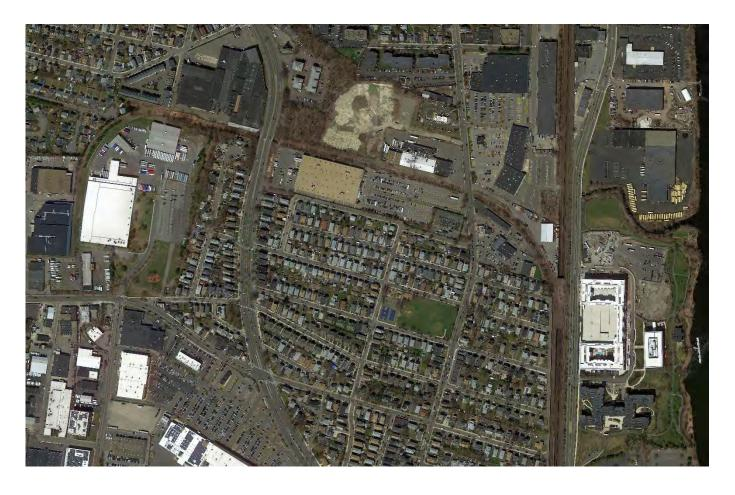


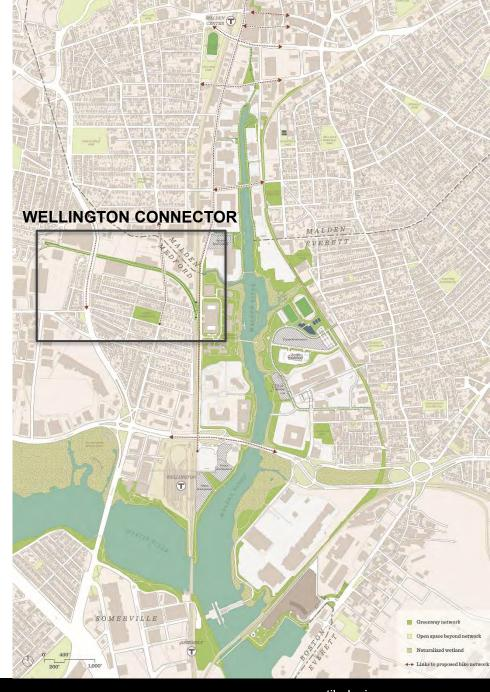
Little Rock, AR





Wellington Connector



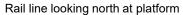






Wellington Connector







Rail spur capped over the MBTA line



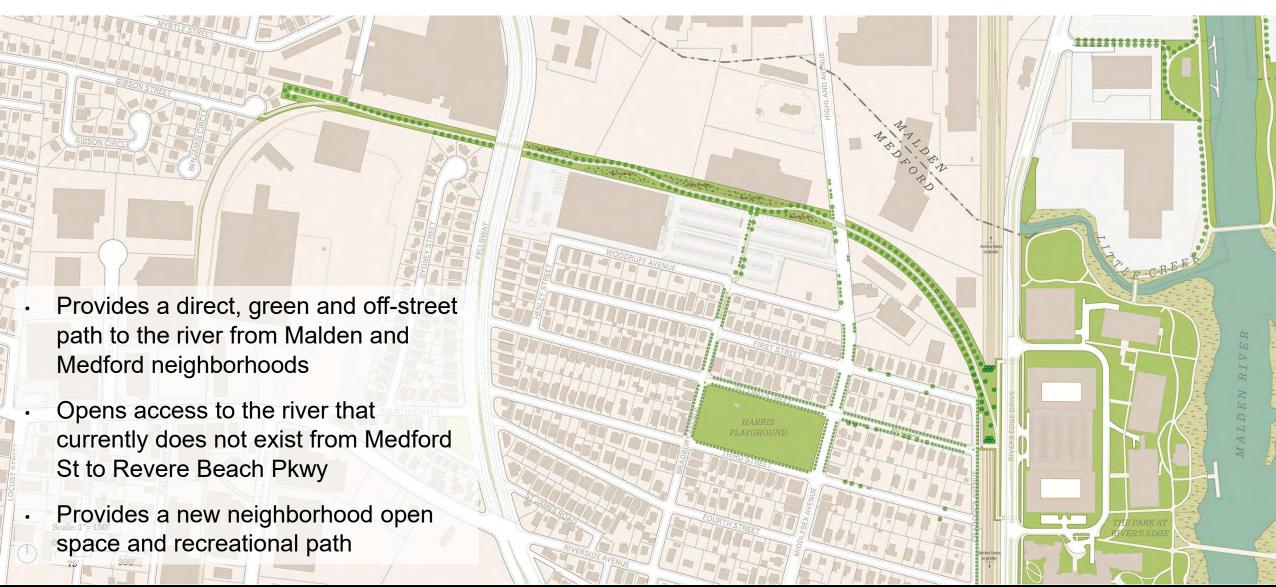
Sound wall and future access to rail park





Wellington Connector: Neighborhood Context

Malden River Greenway





Wellington Connector: Precedent Projects









The 606: Chicago, IL (top and bottom)









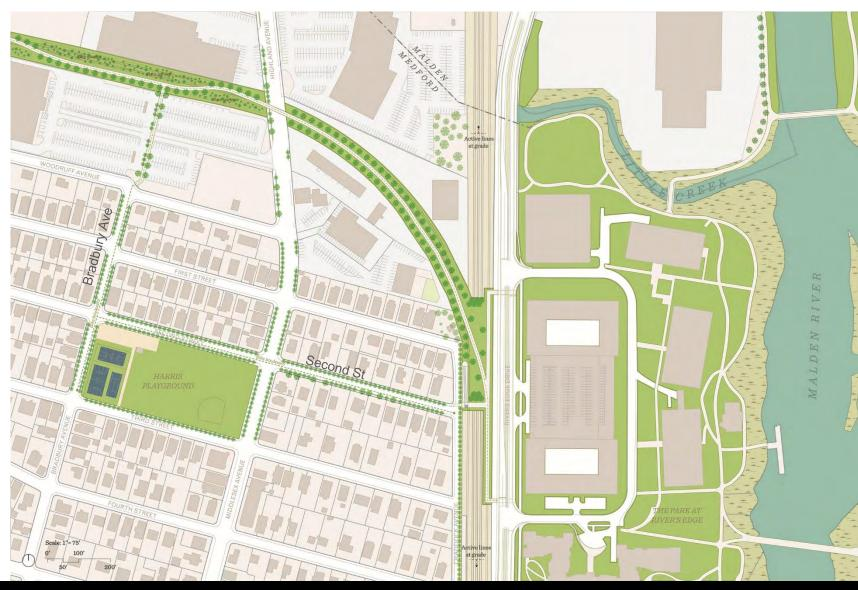
41



Wellington Connector: Neighborhood connections

Malden River Greenway

- Convert Second Street and Bradbury Avenue to bike boulevards (slow neighborhood streets)
- Provides direct connections to Harris Playground along Second Street.
- Potential for additional access point through BJ's parking lot

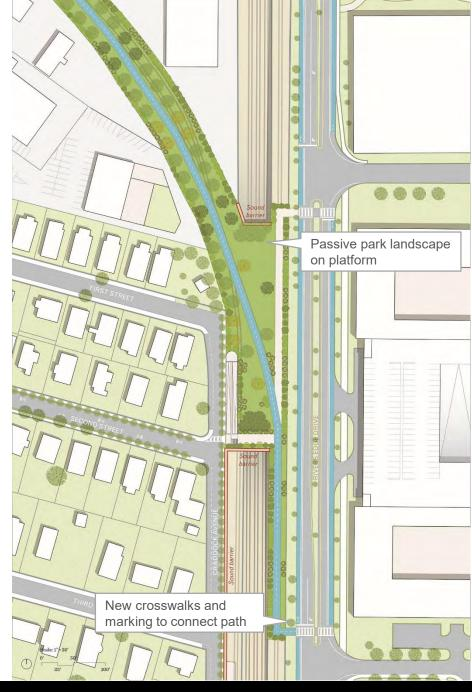






Wellington Connector: Platform

- Ramp and stairs from Second Street provides access to the platform park
- Sound barriers wrap tunnel opening to mitigate removal of portion of existing wall
- Additional street trees along Craddock Avenue protect privacy of immediate neighbors and soften wall edge condition
- The width of travels lanes on River's Edge Drive are reduced, allowing for an in-road cycle track or buffered bike lanes.

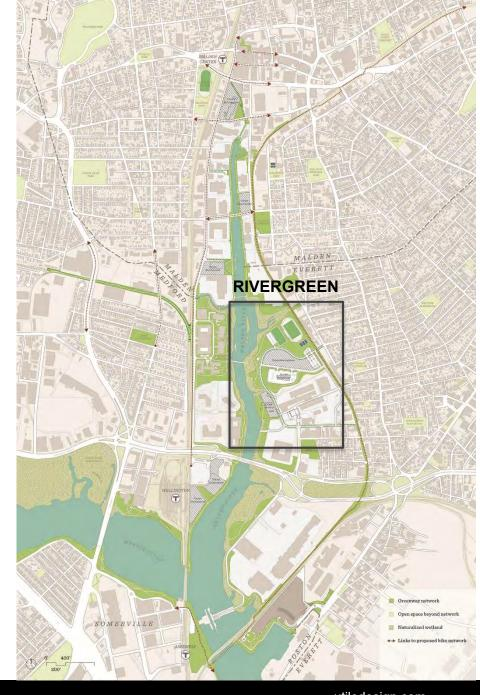






Rivergreen







Rivergreen Site: Existing Conditions





Rivergreen existing conditions looking towards the river



Rivergreen - Current Riverwalk Site Plan

utile

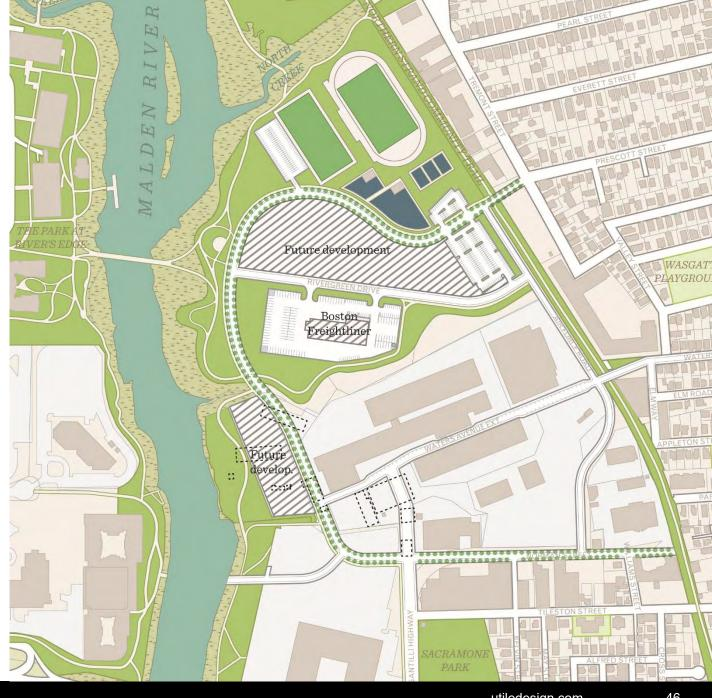
RWA

BLD, BISHOP LAND DESIGN, LLC

Rivergreen Parkway plan

- Almost 2,000 feet of public park frontage
- A connection to Prescott Street and extensions to Waters Avenue and Santilli Highway integrate the area into the existing street network
- Parkway meets the Northern Strand Trail at two locations
- Creates a park promenade with direct access to the Malden River
- Maintains developable area internal to the new riverfront drive.

Malden River Greenway





Rivergreen: Local Riverfront Precedents



Memorial Drive at John Weeks Bridge - Cambridge, MA



Memorial Drive during River Festival - Cambridge, MA



The Esplanade Park – Boston, MA





Storrow Drive along The Esplanade – Boston, MA

utiledesign.com




utile

BLD BISHOP LAND DESIGN, LLC

Rivergreen to River's Edge Open Space Network









The Malden River Basin







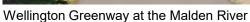
The Malden River Basin

Existing Character

- Broad open views towards a naturalized condition of wetlands on the east bank and an extended river trail on the west bank
- Gateway Center path feels disconnected from the rest of the river trail
- Wellington Greenway extension along the west bank should be a priority











The Malden River Basin





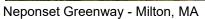
Limerick, Ireland



Jekyll Island, GA

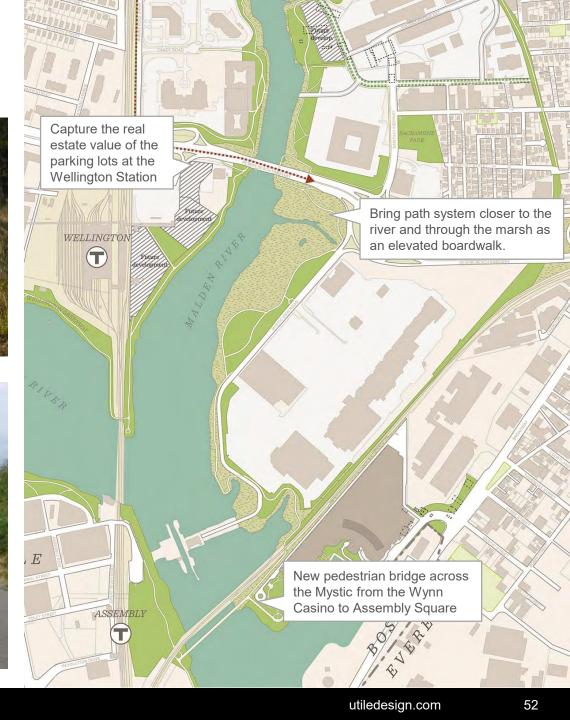


Little Rock, AR






BLD, BISHOP LAND DESIGN, LLC



Recreational Opportunities









BLD BISHOP LAND DESIGN, LLC

Recreational opportunities

Boat Club

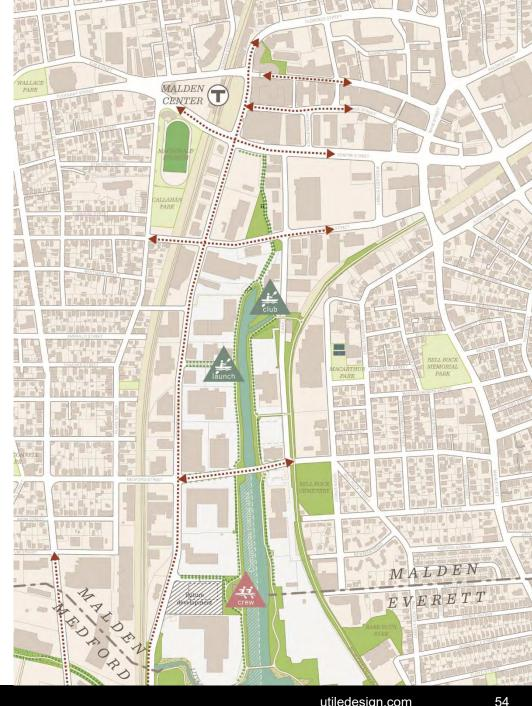
Membership-style operation, people can store boats there, attracts more experienced boaters



Community Boat Club - Cambridge, MA



Malden High School Rowing





Recreational opportunities

Boat Rental

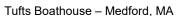
Walk-in canoe/kayak rental, need good staging area for people to get in and out and avoid rowers

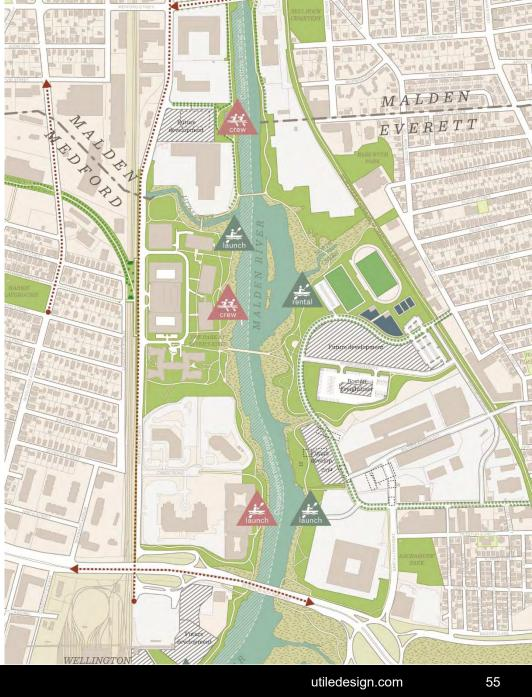
Boathouse

Largest investment/space needed; can hold better boats than a typical rental space; can host other community activities











Recreational opportunities

Boat Launch/Ramp (with parking)

Ramp serves motor boats, needs space for trailers (motor not recommended unless at the mouth of the Malden)

Boat Launch/Ramp (no parking)

Area for people to launch their own boats; needs the least infrastructure











Community Engagement: Project Page

The "official home" of the project: mysticriver.org/maldenrivergreenway

- Project summary and milestones
- Links to on-line mapping survey
- Links to project documents
- Event listings

Project Next Steps:

 Continue to provide your thoughts and ideas about the Malden River Greenway!



MyRWA is working to create a shared vision for a seamless waterfront park system along both sides of the Malden River, connecting communities in Medford, Malden and Everett to this important natural resource. Currently, a little more than 1 mile of the 3.5 miles of shoreline is accessible green space – this is a result of generations of industrial uses. Thanks to local leadership and several brownfield redevelopments, the Malden River is on its way to becoming a central open space amenity for all three cities.

Over the course of 2017, MyRWA will be partnering with cities, local developers/businesses, community groups and citizens to create a comprehensive vision that will support the implementation of vibrant and connected parklands along the river. Utile, the design consultant, will create a master plan and recommendations for new parks, paths, and amenities along the Malden River. The study will also explore the possibility of locating a public boathouse, docks and a pedestrian bridge across the river midway between the Medford Street bridge and the Route 16 bridge.

Join us for a **public workshop** on June 26 to learn more about the plan and to share your vision on the future of the Malden River.

Monday, June 26, 2017 7:00-8:30 pm Malden Public Library 36 Salem St, Malden, MA







utile







